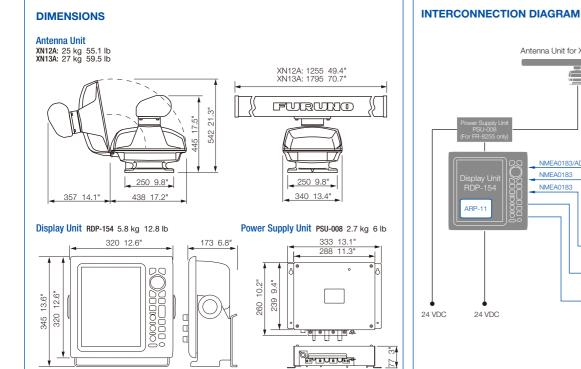
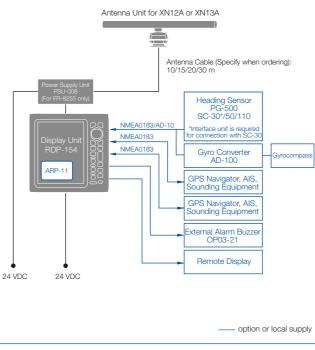
#### 12.1" Color LCD Marine Radar Model FR=8045/8065/8125/8255



SPECIFICATIONS	FR-8045 (4 kW)	FR-8065 (6 kW)	FR-8125 (12 kW)	FR-8255 (25 kW)
GENERAL				
Maximum Range Scale	64 NM	72 NM	72 NM	96 NM
Range discrimination	25 m			
Bearing discrimination	XN12A: 1.9° XN13A: 1.2°			
Minimum Detection Range	25 m			
ANTENNA				
Length*	4 ft (XN12A) or 6 ft (XN13A)			
Rotation Speed*	48 rpm	24 rpm or 48 rpm	24 rpm or 48 rpm	24 rpm or 48 rpm
Wind Load	70 kn	24 rpm: 100 kn 48 rpm: 70 kn	24 rpm: 100 kn 48 rpm: 70 kn	24 rpm: 100 kn 48 rpm: 70 kn
Beamwidth (Horizontal)		XN12A: 1.9°	XN13A: 1.35°	
Beamwidth (Vertical)	22°			
RF TRANSCEIVER				
Frequency	9410±30 MHz (X-band)			
Output Power	4 kW	6 kW	12 kW	25 kW
DISPLAY			'	
Screen Size	12.1 inch color LCD			
Pixel Number	800 (V) x 600 (H) pixels (SVGA)			
POWER SUPPLY				
Power Supply	24 VDC			
Power Consumption	88.8 W	24 rpm: 86.4 W	24 rpm: 93.6 W	24 rpm: 127.2 W
		48 rpm: 93.6 W	48 rpm: 108 W	48 rpm: 136.8 W
INTERFACE				
Input / Output	Input: NMEA0183 Ver. 1.5/2.0/3.0/4.0, AD-10 format Output: NMEA0183 Ver. 1.5/2.0/3.0/4.0, contact signal			
ENVIRONMENT				
Temperature	Antenna Unit: -25 °C to +55 °C Display Unit: -15 °C to +55 °C			
Waterproofing	Antenna Unit: IP26 Display Unit: IP25 (front) IP22 (rear)			
EQUIPMENT LIST				
Standard	Display Unit, Antenna Unit, Power Supply Unit (for FR-8255 only), Installation materials and spare parts			
Option	Auto Plotter Kit ARP-11, External Alarm Buzzer OP03-21, Cable assy., Flush Mount Kit			

\*Specify the antenna length and rotation speed when ordering.





#### Beware of similar products All brand and product names are registered trademarks trademarks or service marks of their respective holders.

FURUNO ELECTRIC CO., LTD. Nishinomiya, Hyogo, Japan www.furuno.com FURUNO U.S.A., INC. Camas, Washington, U.S.A. www.furunousa.com FURUNO (UK) LIMITED Havant, Hampshire, U.K. www.furuno.co.uk FURUNO FRANCE S.A.S. Bordeaux-Mérignac, France www.furuno.fr

FURUNO SVERIGE AB Västra Frölunda, Sweden FURUNO ITALIA S.R.L. Gatteo Mare, Italy www.furuno.it www.furuno.se FURUNO ESPAÑA S.A. FURUNO FINLAND OY Madrid, Spair Espoo, Finland www.furuno.es vww.furuno.fi FURUNO DANMARK A/S FURUNO POLSKA Sp. Z o.o. Gdynia, Pol lvidovre. Der ww.furuno.dk w furuno n FURUNO NORGE A/S FUBUNO EURUS LLC ind. N

SPECIFICATIONS SUBJECT TO CHANGE WITHOUT NOTICE

FURUNO SINGAPORE PTE LTD Singapore www.rico.com.sg FURUNO DEUTSCHLAND GmbH Rellingen, Germany www.furuno.de FURUNO HELLAS S.A. Piraeus, Greece www.furuno.gr FURUNO (CYPRUS) LTD Limassol, Cyprus www.furuno.com.cy

FURUNO CHINA CO., LTD. Hong Kong FURUNO SHANGHAI CO., LTD. Shanghai, China www.furuno.com/cn

#### 1608PDF Catalogue No. CA000001039

## 12.1" Color LCD Marine Radar **FR-8045/8065/8125/8255**

### Furuno's advanced DSP technology brings a new level of performance to marine radar





Dor . Digital olgital i rocessing

ALANNA ALANA

BANCE.

CUSTOR

THALL

(23)

GAIN

Leso,

www.furuno.com

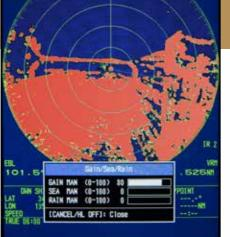
# Equipped with state of the art signal processing and UHD<sup>TM</sup> digital radar technology!

The 12.1" color radar FR-8005 series features state of the art signal processing, which makes it easier to identify targets in heavy rain and poor visibility. The FR-8005 radar can discern between rain and surface reflections, providing the ability to find and track the movement of rain clouds as well as removing unnecessary echoes. For tracking the movement of other vessels at sea, "True Motion Trails" can be displayed as well as AIS/TT target-tracking with a zoom display function. When the vessel is in motion, the radar echoes move smoothly on the main display thanks to the "True View Mode".

- One-touch auto-adjust settings for Gain/Sea clutter/Rain clutter.
- 48 rpm high-speed antenna rotation. Displays information clearly in narrow passages and on high-speed vessels.
- Wide viewing angle LCD for great visibility from any direction.

#### **Advanced Signal Processing**

Even during rainfalls or severe weather conditions, radar echoes are clearly displayed, and unnecessary echoes can be removed instantly with ease. Compared with current radars (FR-8002 series) the technology for removing sea, rain and snow clutter has been greatly enhanced utilizing FURUNO's state of the art knowledge in digital signal processing.



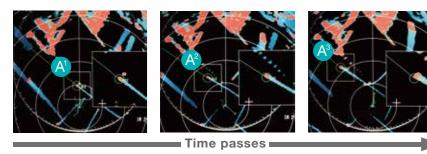
A/C Rain turned off, the marina is completely covered by the rain echo.



A/C Rain turned on, the marina appears clearly.

#### **Target-Tracking Zoom Display Function**

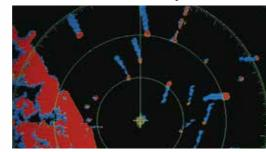
When using the Target mode, vessels close by and vessels on intersecting courses are automatically displayed zoomed in. These targets will remain displayed for as long as they pose any concern. Target Trails are also displayed, making it easy for the user to determine the movements of individual vessels.



%AIS transponder and ARP-11 are required to use the zoom display function

#### **True Trail Mode**

When using the True Trail Mode, moving objects will show up on the main screen with a colorful trail. These trails make it possible to see the movement of nearby vessels in the blink of an eye.



% Heading data and positional data are required



#### **True View Mode**

The radar echoes move smoothly on the main display thanks to the "True View Mode". The True View Mode is based on the head-up mode. During the radar sweep, the echoes move according to the heading of your ship. Since the echoes move in real-time, the discrepancy between an observed target and what is displayed on the radar screen is greatly reduced.

%Heading data is required to use the True View Mode

#### **Full-Screen Mode and Off-Center Mode**

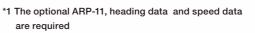
Make use of the whole display surface with the Full-Screen mode, giving you more information when making important decisions. When combining Full-Screen mode with Off-Center mode any target or point of interest can be observed in detail. The overlay information can be turned off, to observe targets obstructed by the text as well as providing an unobstructed radar view.

#### Target tracking (TT)\*1 and AIS display\*2

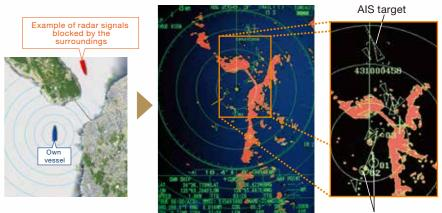
The Target Tracking (TT) feature continously tracks and provides positional information for up to ten targets.

An AIS device-equipped FR-8005 series radar can track target heading, name, speed and direction of movement. With AIS it is possible to identify and track the movement of other vessels in heavy fog, during nighttime and

otherwise difficult conditions. Another benefit is that with AIS you can identify obscured targets that the radar signals cannot reach, giving you more time to act. AIS can display up to 100 targets simultaneously, TT can display up to 10 different targets simultaneously.




\*2 AIS receiver and heading data are required







Off-center mode



Without overlay information

TT target